



Survey and Mapping Office, Lands Department, The Government of HKSAR  $\odot$  Copyright reserved-reproduction by permission only.

香港特別行政區政府地政總處測繪處©版權所有,未經許可,不得複製。

Adopted from part of the aerial photograph taken by the Survey and Mapping Office of Lands Department at a flying height of 3,000 feet, Photo No.E102349C, dated 26 July 2020. 摘錄自地政總署測繪處於2020年7月26日在3,000呎飛行高度拍攝之鳥瞰照片,編號為E102349C。


## Notes:

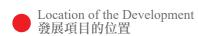
- 1. The above aerial photograph is available for free inspection at the sales office(s) during opening hours.
- 2. The above aerial photograph shows slightly more than the area required under the Residential Properties (First-hand Sales) Ordinance due to the technical reason that the boundary of the Development is irregular.

# 備註:

- 1. 上述鳥瞰照片可於開放時間向售樓處免費查閱。
- 2. 由於發展項目的邊界不規則的技術原因,上述鳥瞰照片顯示稍多於〈一手住宅物業銷售條例〉所要求顯示 的範圍。

This blank area falls outside the coverage of the aerial photograph 鳥瞰照片並不覆蓋本空白範圍





Survey and Mapping Office, Lands Department, The Government of HKSAR © Copyright reserved-reproduction by permission only.

香港特別行政區政府地政總處測繪處©版權所有,未經許可,不得複製。

Adopted from part of the aerial photograph taken by the Survey and Mapping Office of Lands Department at a flying height of 6,900 feet, Photo No.E159460C, dated 7 April 2022

摘錄自地政總署測繪處於2022年4月7日在6,900呎飛行高度拍攝之鳥瞰照片,編號為E159460C。

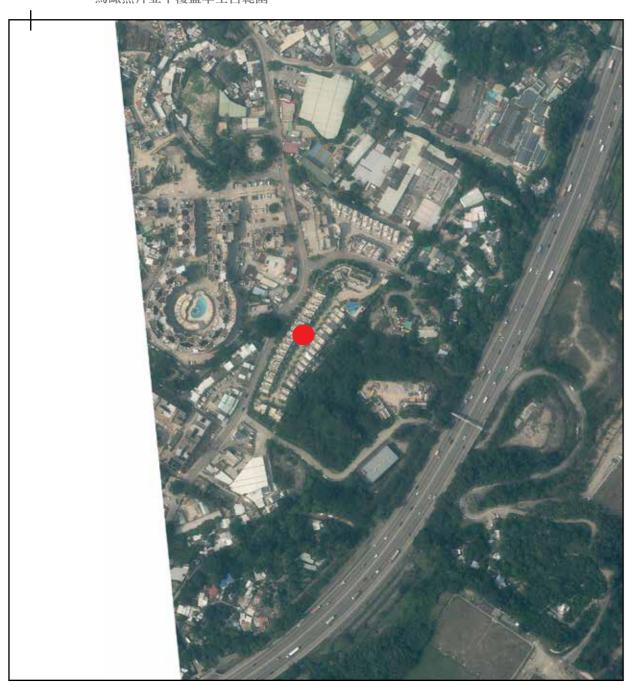
## Notes:

- 1. The above aerial photograph is available for free inspection at the sales office(s) during opening hours.
- The above aerial photograph shows slightly more than the area required under the Residential Properties (First-hand Sales) Ordinance due to the technical reason that the boundary of the Development is irregular.

# 備註:

- 1. 上述鳥瞰照片可於開放時間向售樓處免費查閱。
- 由於發展項目的邊界不規則的技術原因,上述鳥瞰照片顯示稍多於〈一手住宅物業銷售條例〉所要求顯示 的範圍。

This blank area falls outside the coverage of the aerial photograph 鳥瞰照片並不覆蓋本空白範圍





Survey and Mapping Office, Lands Department, The Government of HKSAR  $\odot$  Copyright reserved-reproduction by permission only.

香港特別行政區政府地政總處測繪處©版權所有,未經許可,不得複製。

Adopted from part of the aerial photograph taken by the Survey and Mapping Office of Lands Department at a flying height of 6,900 feet, Photo No.E159461C, dated 7 April 2022. 摘錄自地政總署測繪處於2022年4月7日在6,900呎飛行高度拍攝之鳥瞰照片,編號為E159461C。

## Notes:

- 1. The above aerial photograph is available for free inspection at the sales office(s) during opening hours.
- 2. The above aerial photograph shows slightly more than the area required under the Residential Properties (First-hand Sales) Ordinance due to the technical reason that the boundary of the Development is irregular.

# 備註:

- 1. 上述鳥瞰照片可於開放時間向售樓處免費查閱。
- 2. 由於發展項目的邊界不規則的技術原因,上述鳥瞰照片顯示稍多於〈一手住宅物業銷售條例〉所要求顯示的範圍。